∞

SAVING LIVES **CHANGING** LIVES

/ Field Office

1 Warehouse

->- Sea Route Open

->- Sea Route Closed

Refugee Camp

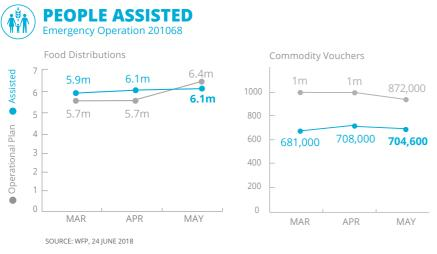
Transit Camp

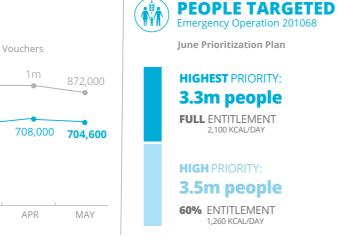
Port with Restricted Access

Port Open

Port Closed

Yemen



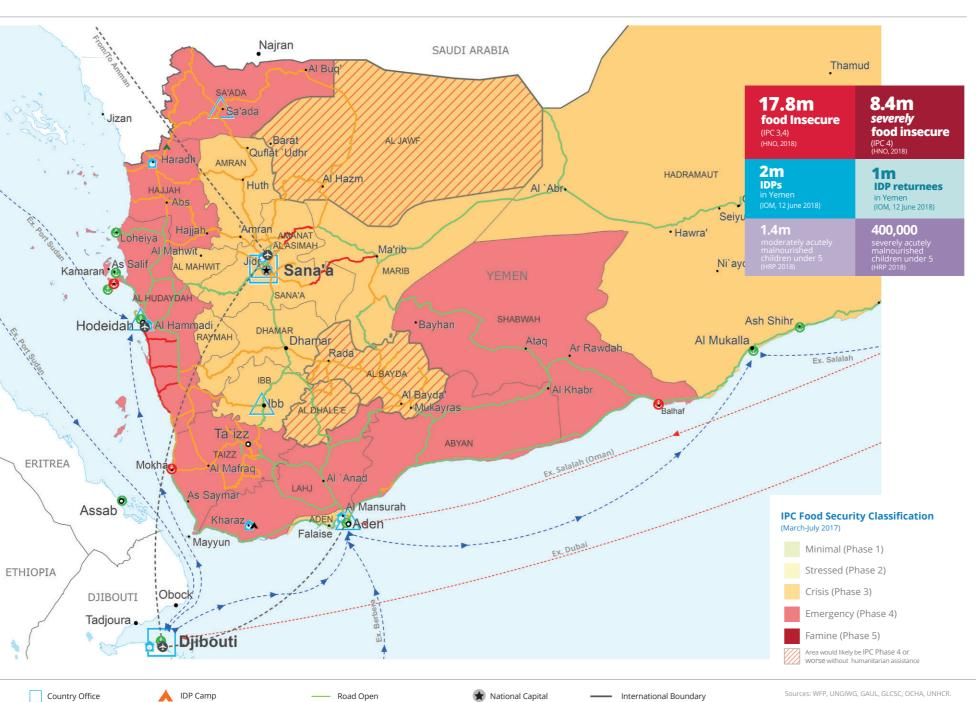




The designations emplooyed and the presentation of material in the map(s) do not imply the expression of any opinion on the part of WFP concerning the legal or

constitutional status of any country, territory, city or sea, or concerning the delimitation of its frontiers or boundaries.

© World Food Programme 2018.



Major Town

Small Town

Intermediate Town

— Governariate Boundary

Surface Waterbody

River

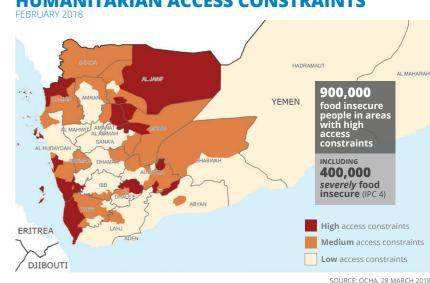
Road with Restricted Access

Closed Road

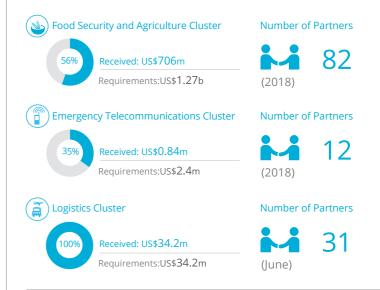
---- UNHAS Route

UNHAS Connection

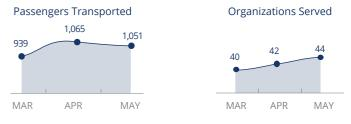
HUMANITARIAN ACCESS CONSTRAINTS



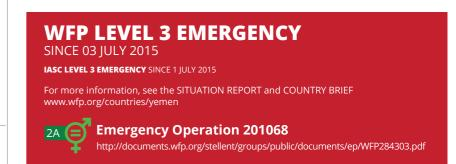
WFP LED & CO-LED CLUSTERS



▼ UN Humanitarian Air Service (UNHAS)



SOURCES: OCHA FTS, 26 JUNE 2018; WFP, 12 JUNE 2018; CLUSTERS 29 JUNE 2018



Produced by the WFP Operations Centre (OPSCEN) jointly with Country Office and Regional Bureau Cairo. This dashboard is based on best available information at the time of production. Future updates may vary as new information